



scadal Éireann	
ect Ireland	
040	

•	Date	DIII	Onixu	, ibb a	Description			1	
2	31/05/2024	DM	SQ	COD	PLANNING ISSUE	A Larnr	ód Éireann		
						Irish	ód Éireann Rail	P	KU
						Date 07/09/2023	Scale 1:75000 @ A1 1:150000 @ A3	Drawn DM	Checked SQ
						Project Code	Originator Code	QMS Code	
						D+WP56	ARP		279933-00

P02

S4

1 of 18

D+WP56-ARP-ZZ-NL-DR-EVBD-100021







© Ordnance Survey Ireland and Government of Ireland. All O.S. data used for plans are printed under "Copyright Ordnance Survey Ireland 0039723 (OSI Aerial Data or OSI Lidar Data) & 2023/ OSi\_NMA\_180 (OSi Vector Data)". All elevations are in metres and relate to OSi Geoid Model (OSGM02) Malin Head as defined by existing Project Control. All Co-ordinates are in Irish Transverse Mercator Grid (ITM) as defined by OSi active GPS station Tallaght College (TLLG).



Tionscadal Éireann Project Ireland 2040

Rev	Date	Drn	Спка	Арра	Description					
P02	31/05/2024	DM	SQ	COD	PLANNING ISSUE	🔺 🕨 larnı	Iarnród Éireann			
						l Irish	Rail	$P$	<b>IK</b> U	
						Data	Scale	Duraum	Checked	
						Date 07/09/2023	1:5000 @ A1 1:10000 @ A3	Drawn DM	SQ	
						Project Code	Originator Code	QMS Code		
						D+WP56	ARP		279933-00	

## FIGURE 8.3: HABITAT MAPPING

Approved

COD

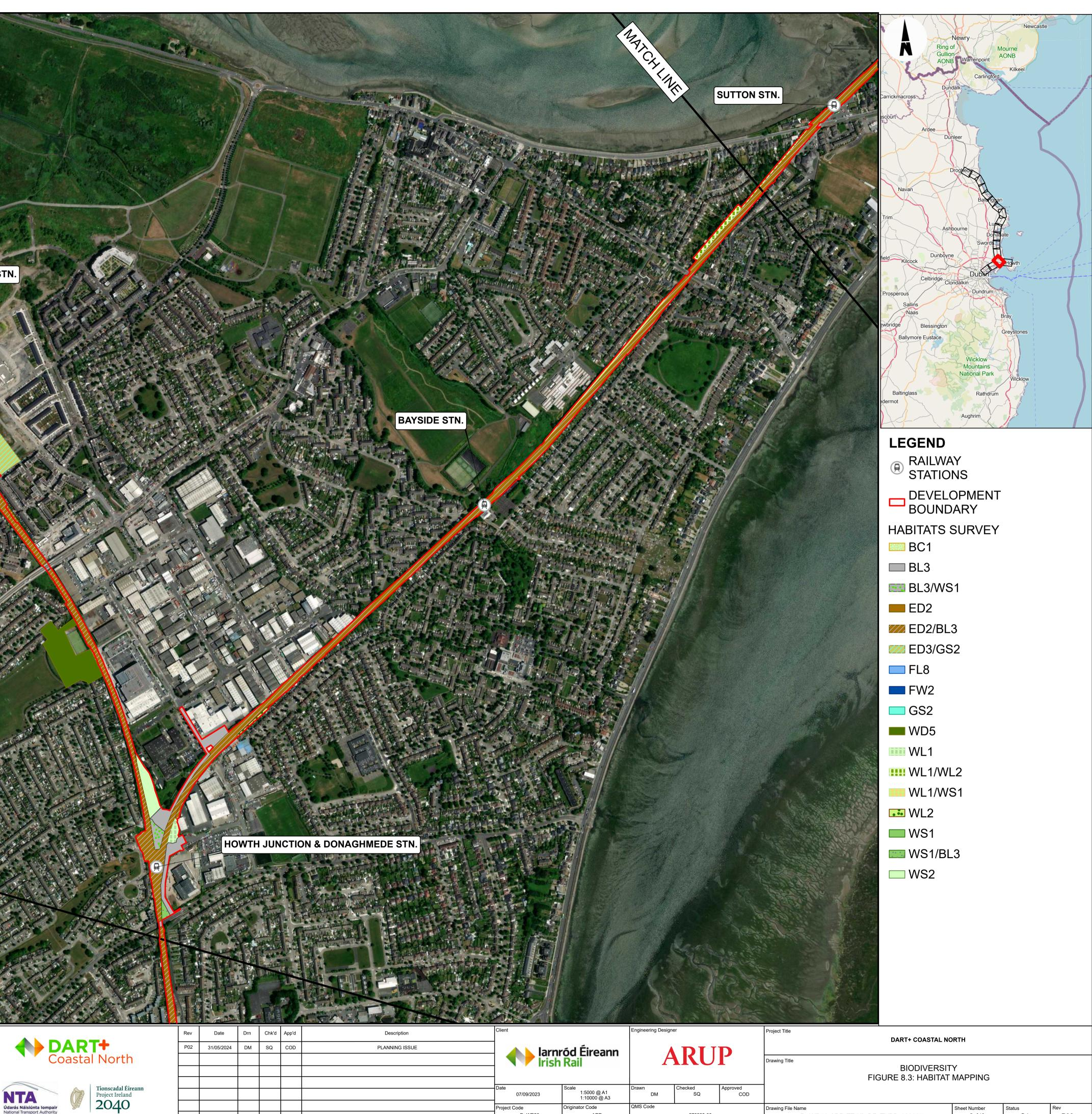
Status

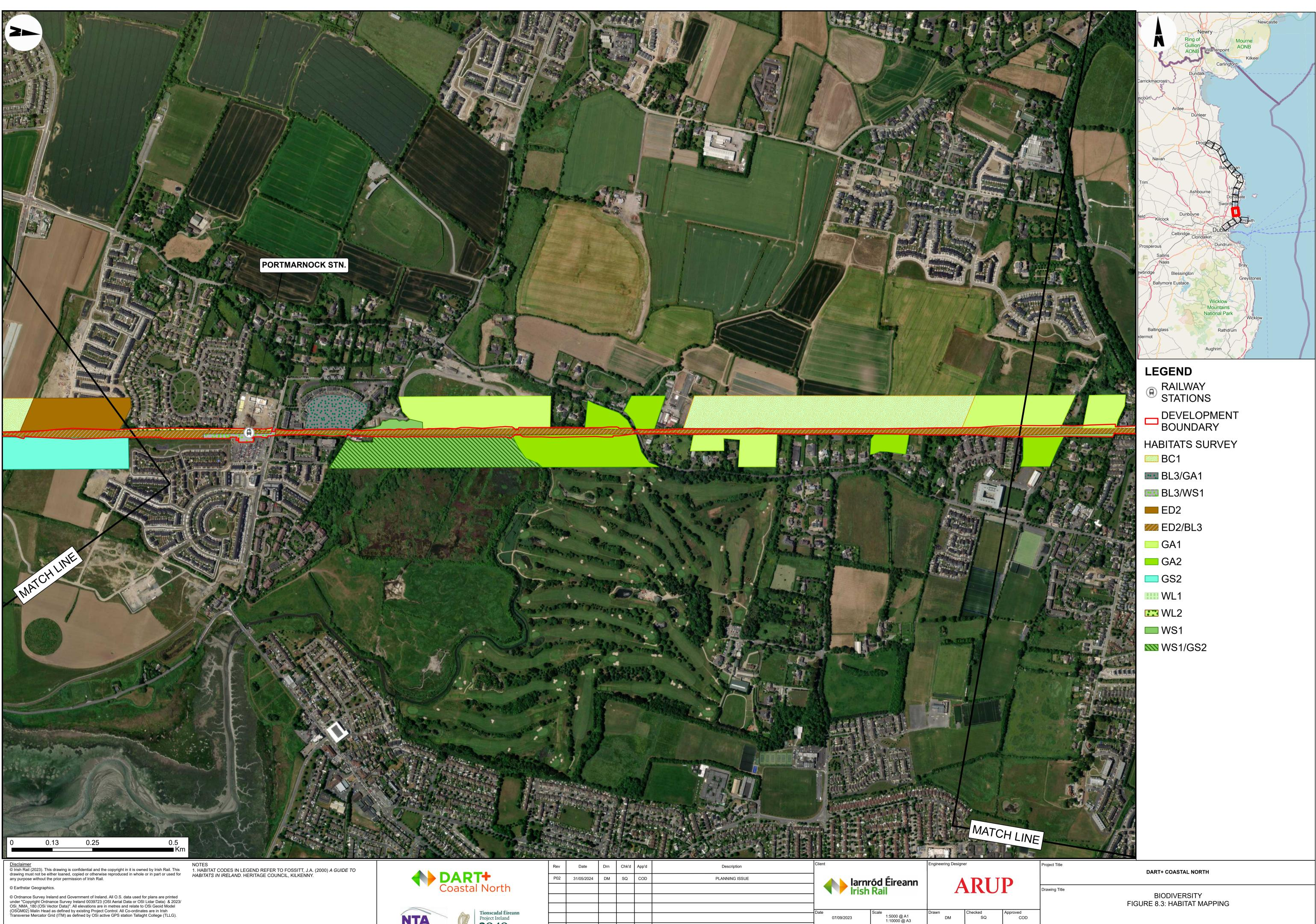
S4













LANT						
RUP		Project Title	DART+ COASTAL NO	RTH		
		Drawing Title BIODIVERSITY FIGURE 8.3: HABITAT MAPPING				
ecked SQ	Approved COD					
279933-00		Drawing File Name D+WP56-ARP-ZZ-NL-DR-EVE		Sheet Number 6 of 18	Status S4	Rev P02

MS Code

riginator Code

ARP

roject Code

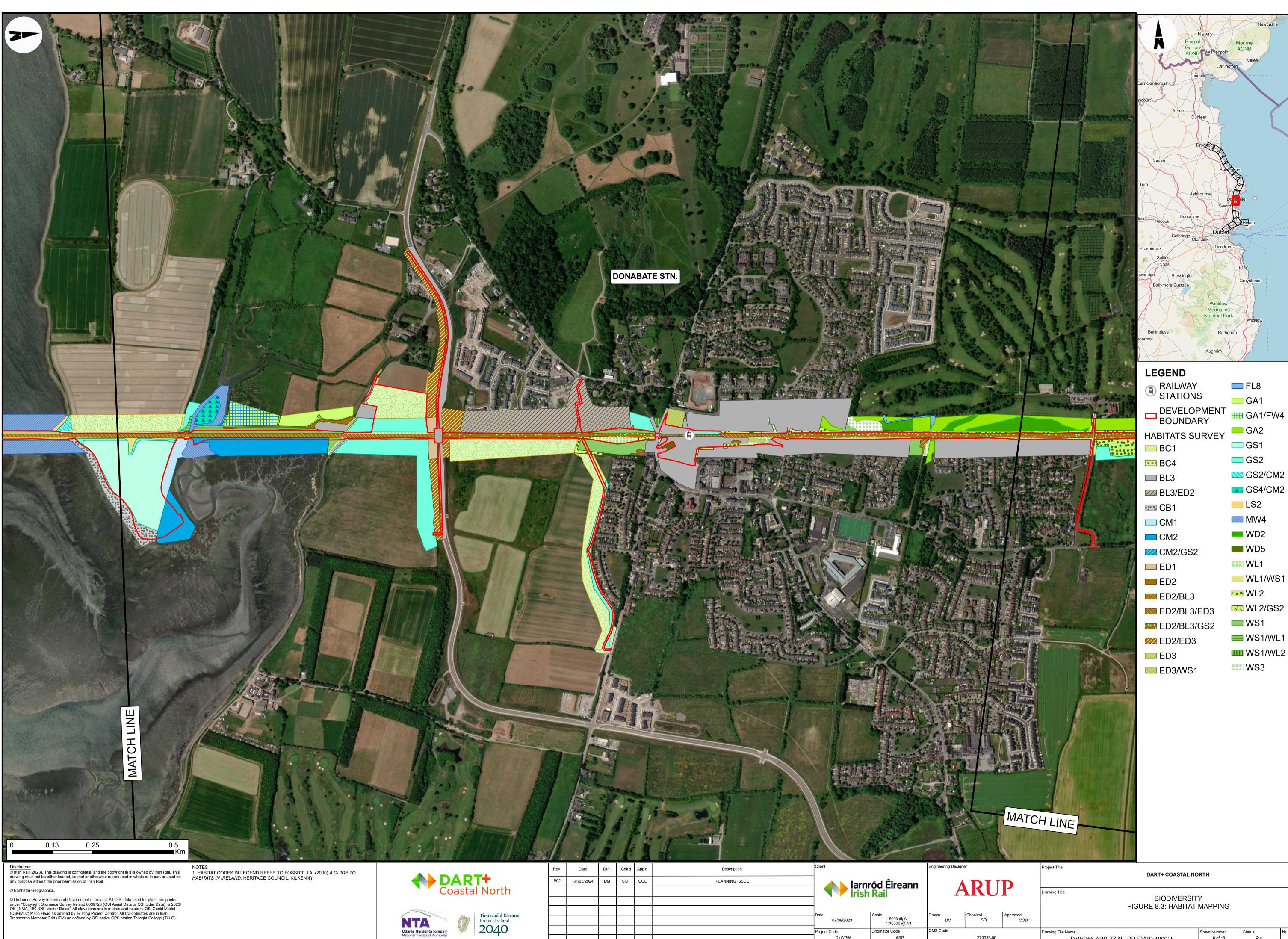
D+WP56

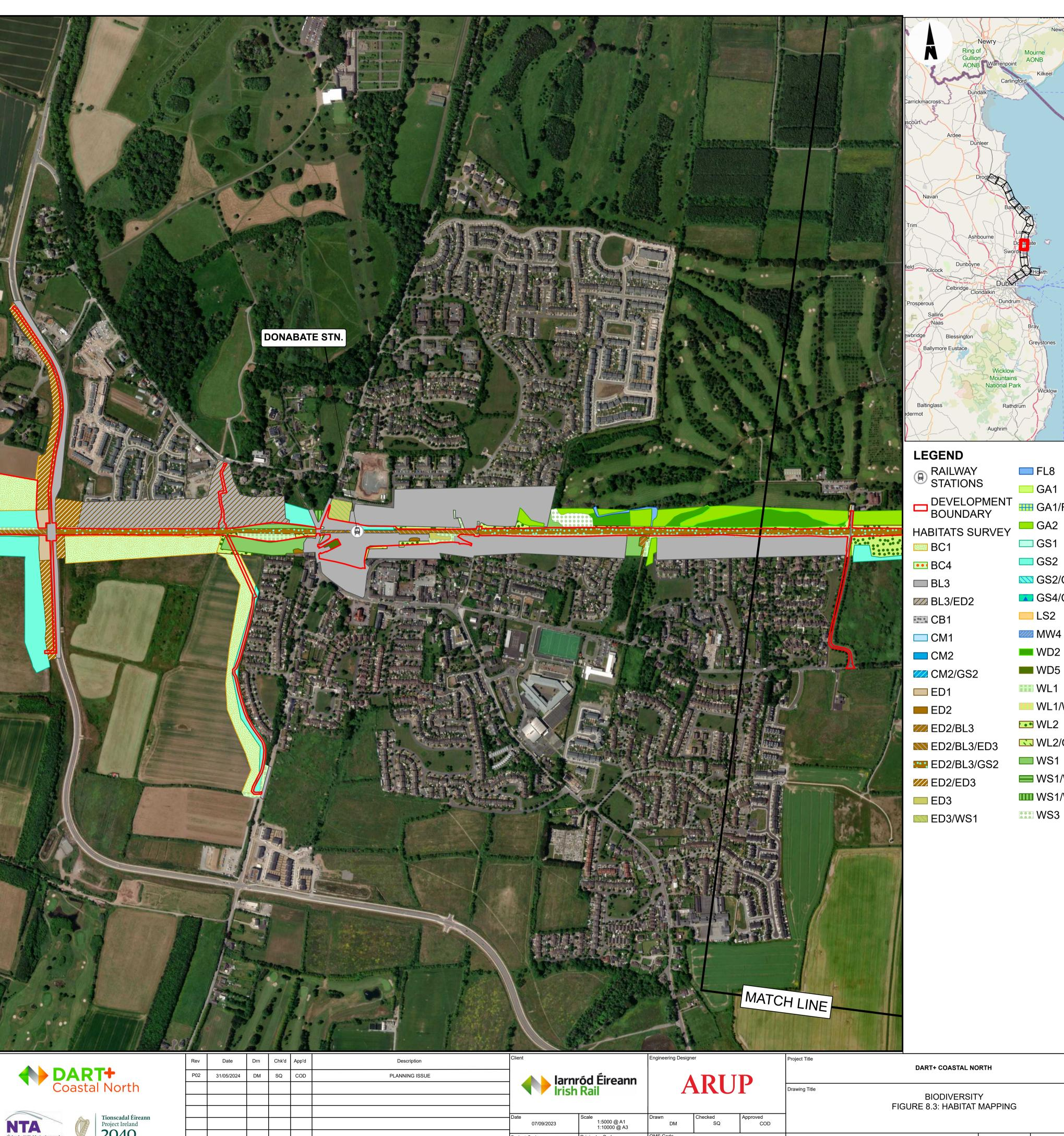




lorth
n <b>scadal Éireann</b> ect Ireland
040

Date	Drn	Chk'd	App'd	Description					
05/2024	DM	SQ	COD	PLANNING ISSUE	🔺 🕨 larnr	ród Éireann			
					<b>Irish</b>	ód Éireann Rail			
					Date	Scale	Drawn	Checked	Б
					07/09/2023	1:5000 @ A1 1:10000 @ A3	DM	SQ	
					Project Code	Originator Code	QMS Code		-
					D+WP56	ARP		279933-00	





D+WP56

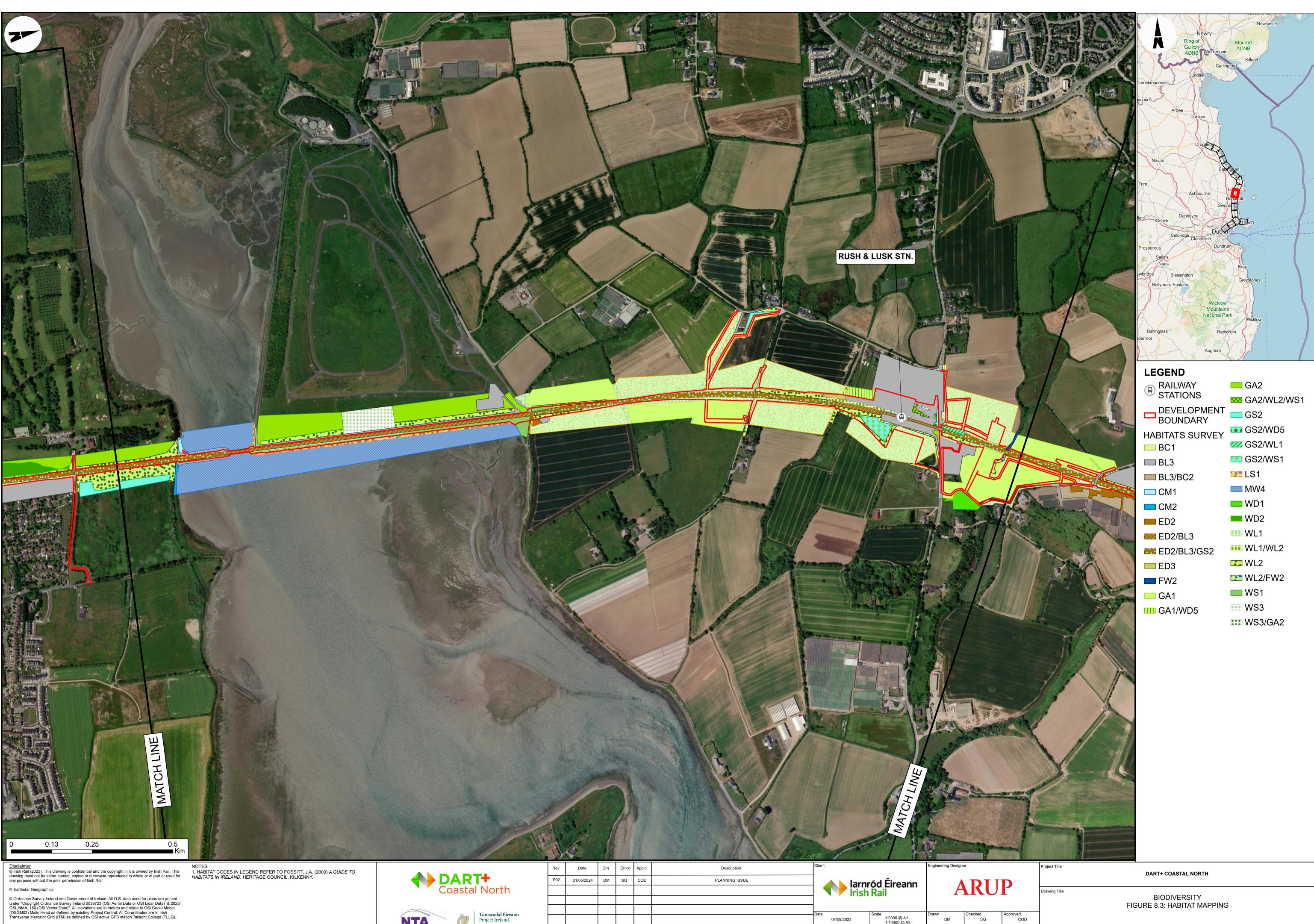
ARP

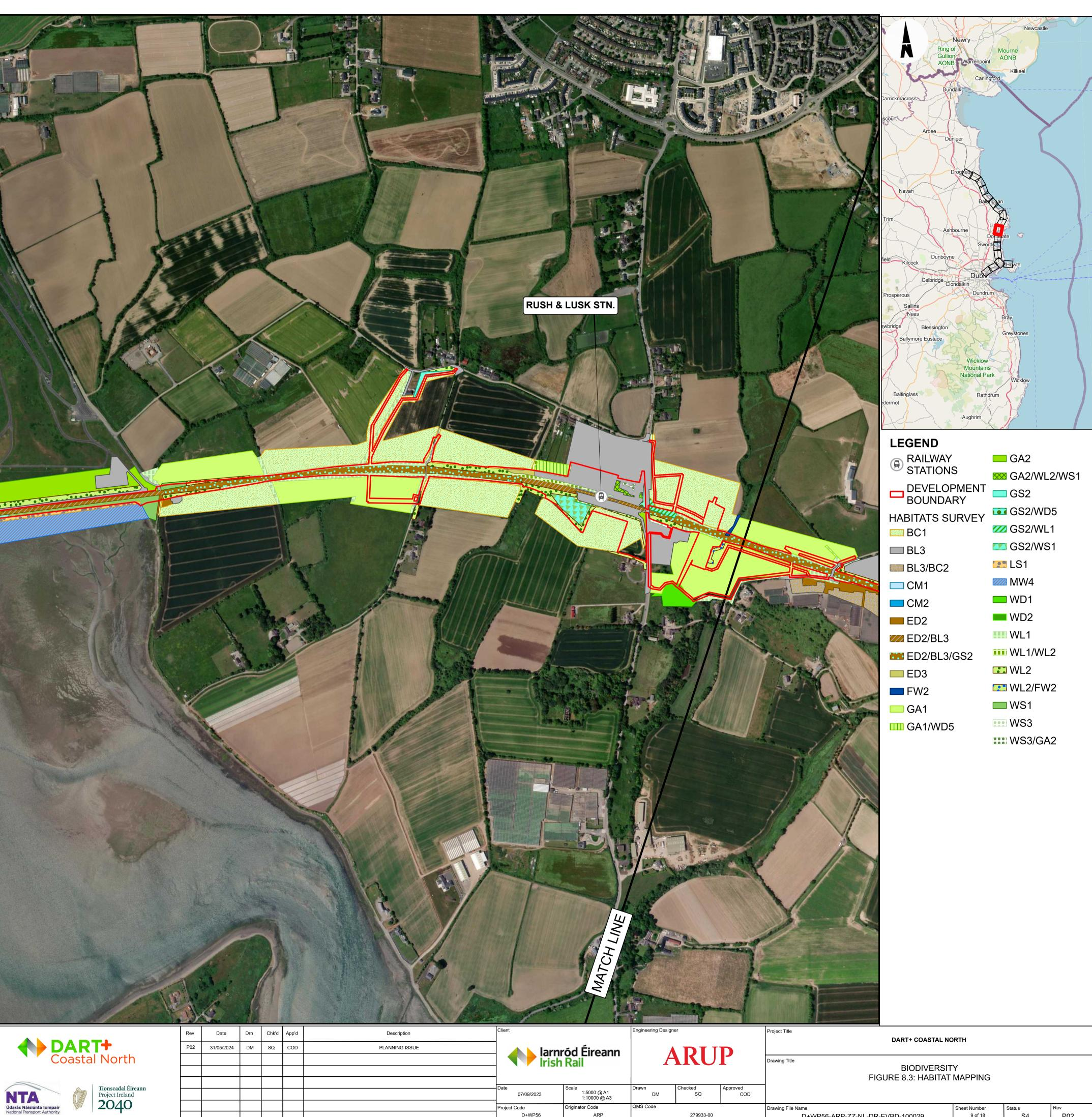
279933-00

TAL NORTH			
RSITY			

S4

P02





D+WP56

ARP

LEGEND	
RAILWAY STATIONS	GA2
	🔀 GA2/WL2
DEVELOPMENT BOUNDARY	GS2
HABITATS SURVEY	GS2/WD
BC1	ZZ GS2/WL1
BL3	🔼 GS2/WS <sup>2</sup>
BL3/BC2	LS1
CM1	ZZZ MW4
CM2	WD1
ED2	WD2
🚧 ED2/BL3	WL1
🗮 ED2/BL3/GS2	🚥 WL1/WL2
ED3	WL2
FW2	💌 WL2/FW2
GA1	WS1
IIII GA1/WD5	••• WS3
	WS3/GA2

279933-00

Rev

S4